Public Rights of Way Committee 4 July 2019

Public Path Orders

Report of the Chief Officer for Highways, Infrastructure Development and Waste

Please note that the following recommendation is subject to consideration and determination by the Committee before taking effect.

Recommendation: It is recommended that the report be noted.

1. Summary

Since the last Committee the following Public Path Orders have been made and confirmed under delegated powers. Plans are attached in the appendix to this report.

(a) Diversion Orders

- (i) Footpath Nos. 1a, 5 & 6, Dowland & Footpath No. 5, Iddesleigh Public Path Diversion & Definitive Map & Statement Modification Order 2018
- (ii) Footpath No. 11, Uplowman Public Path Diversion & Definitive Map & Statement Modification Order 2018
- (iii) Footpath Nos. 11 & 12, Washford Pyne & Footpath No. 4, Woolfardisworthy Public Path Diversion & Definitive Map & Statement Modification Order 2016
- (iv) Footpath Nos. 3 & 4, Bittadon Public Path Diversion & Definitive Map and Statement Modification Order 2019
- (v) Bridleway No. 6, Chulmleigh Public Path Diversion & Definitive Map & Statement Modification Order 2019

(b) Extinguishment Orders

(i) Footpath No. 20, Mortehoe Public Path Extinguishment & Definitive Map & Statement Modification Order 2019

(c) Creation Orders/Agreements

(i) Footpath No. 30, Mortehoe Public Path Creation & Definitive Map & Statement Modification Order 2019

Meg Booth

Chief Officer for Highways, Infrastructure Development and Waste

Electoral Divisions: Torrington Rural; Tiverton East; Hatherleigh & Chagford; Creedy, Taw & Mid Exe; Combe Martin Rural; and Chulmleigh & Landkey

Local Government Act 1972: List of Background Papers

Contact for enquiries: Helen Clayton

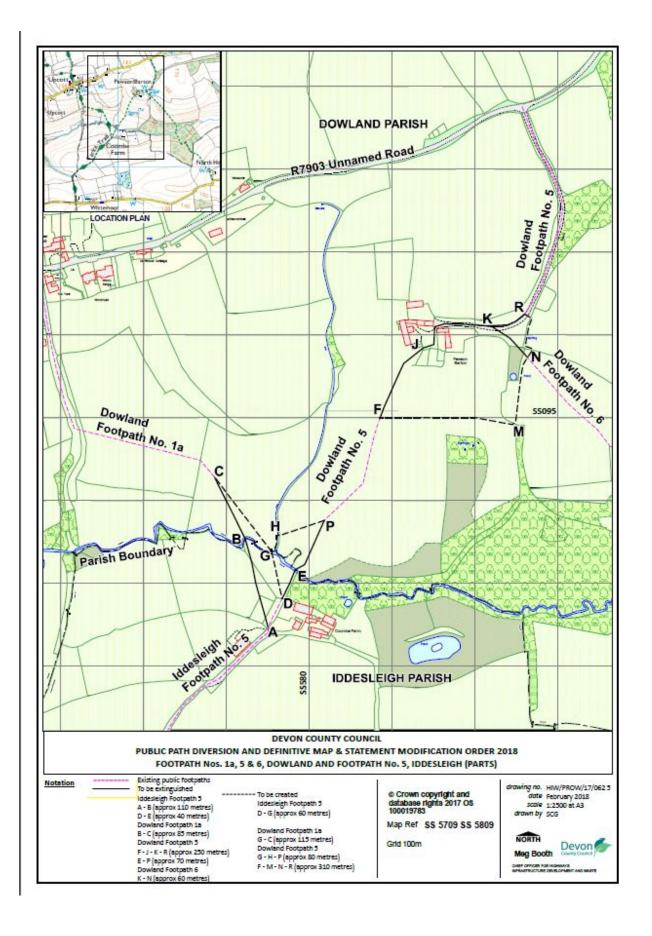
Room No: ABG Lucombe House, Exeter

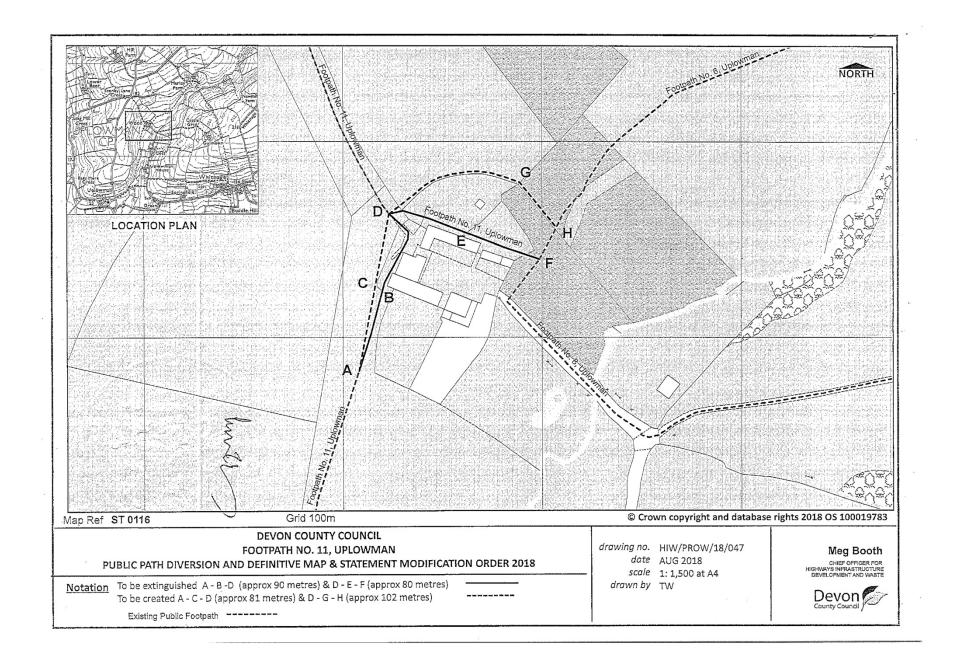
Tel No: 01392 383000

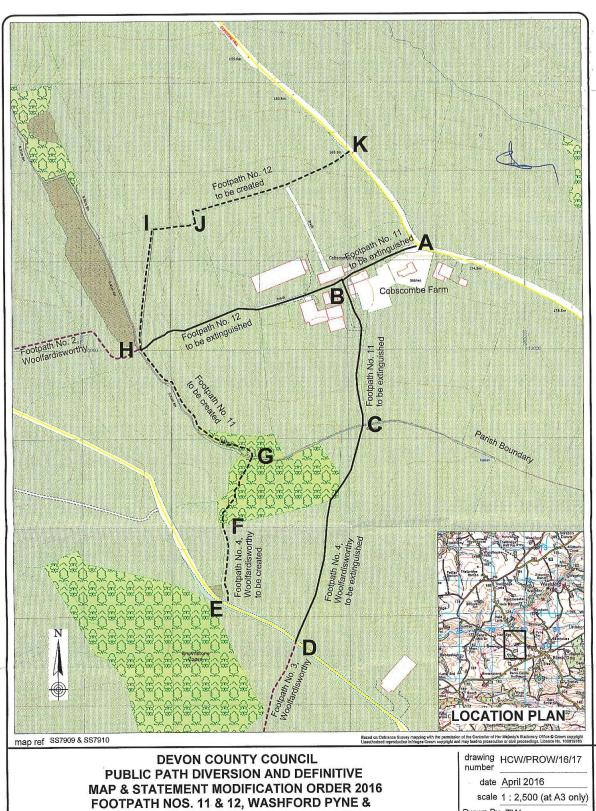
Background Paper Date File Ref.

None

hc290519pra sc/cr/Public Path Orders 02 210619







FOOTPATH NO. 4, WOOLFARDISWORTHY

Footpath No. 11, Washford Pyne Footpath No 12, Washford Pyne Footpath No. 4, Woolfardisworthy

To be Extinguished

A - B - C (approx 265m) B - H (approx 245m) C - D (approx 260m)

To be Created

G - H (approx 185m) H - I - J - K (approx 385m) E - F - G (approx 175m)

Drawn By TW



David Whitton

